2015/2016 Emergency Preparedness Information


An important message from the Beaver County

Emergency Management Agency

Residents of Beaver County
Keep this information in a handy place for ready reference

RESPONSE REQUESTED

DO NOT DISCARD





September 2015

DEAR BEAVER COUNTY RESIDENTS:

This brochure contains important information for residents living or working within the 10-Mile Emergency Planning Zone for Beaver Valley Power Station. Please keep this information handy as it contains information and actions of you will need in the unlikely event of an emergency at the Beaver Valley Power Station. Should an emergency occur, you need to be prepared.

If an emergency occurs at Beaver Valley Power Station there could be a release of radiation. Exposure to radiation can be harmful to your health. If a serious accident occurs, you might need to leave the area or take shelter. Response plans are explained in this brochure.

Beaver County Emergency Services is providing this information because it is important to you and your family in the event of an emergency. We ask that you read it all and talk it over with members of your family. Information that is included is:

- What you should do if you hear the emergency sirens in your area.
- What you should do if you are asked to "Shelter In Place."
- What you should do if you are asked to "evacuate."

Remember the best way to stay safe in an emergency is to know what to do. Stay calm and help each other. This brochure is designed to help you.

Beaver County has also implemented a new mass notification system to alert our residents. Please review the information on the following page to see how you can receive emergency notifications at your home and on your mobile devices.

Enclosed with this brochure are Special Needs Cards. These cards are very important in helping us successfully assist you should an emergency occur. One is for our farmers and the other is for those who would need special help during an evacuation because of physical impairment or special medical problems. Every year, you should fill out this card if it applies to you and return it to us. This information will be kept on file at the Beaver County Emergency Services Center. We request that residents submit a new card every year.

We will mail the enclosed cards on an annual basis, and this information will be kept confidential. To keep our database current, these cards must be submitted annually. If you wish, complete and sign the card, turn the completed portion of the card to the inside, and tape the card shut. The card has pre-paid postage and will not require a stamp prior to mailing. You may also print these cards online at www.beavercountypa.gov/emergency-services.

Please keep this brochure in a handy place for ready reference. Also, emergency information is available on your county emergency management website, beavercountypa.gov. If you would like a separate copy of this information please call our office at 724-775-1700.

Wesley W. Hill

Director

Beaver County Emergency Services

Wester W. Hill

Beaver County Alerts **Information**

SWIFT911[™] EMERGENCY ALERTS

In an effort to provide more reliable and effective communications with citizens, Beaver County has implemented Swiftreach Networks, Inc. as our emergency notification provider.

SWIFT911 is a system designed to make phone calls to specific people or areas in the event of an emergency. Beaver County Emergency Management will use this system to notify citizens by phone, text message and email of emergency information. The system can make thousands of calls in a minute to convey vital information. These messages may include information on nuclear power plant accidents, floods, fires, water emergencies, road closures, missing persons, evacuation orders, and weather emergencies.

The Swiftreach Network Data has been provided by a third party data provider and only includes listed phone numbers in Beaver County. It is important for residents and business owners to provide contact information such as unlisted, unpublished or cell phone numbers. Accurate numbers in the database help to ensure emergency information will be passed on to everyone in a timely manner. All calls you receive will have the caller ID of "Beaver County." Your information will not be provided to any outside agencies or companies.

TO SIGN UP FOR SWIFT911 EMERGENCY ALERTS

Text: **SWIFT911** to **99538** on your mobile device **OR**Go to: www.beavercountypa.gov and click on the **SWIFT**911 link



A new page will open prompting the user to "Register Now"



A new page will open prompting the user to enter their information. Once completed select **"Submit Registration"**



Emergency Information

WHAT SHOULD I DO IF I'M TOLD TO SHELTER-IN-PLACE?

- Go indoors and stay there. Shelter pets.
- Listen to your local Emergency Alert System radio or television station for emergency information.
- Close all doors, windows and vents. Turn off all fans, air conditioners or other source of outside air.
- You might need to warn a friend or family member. If so, limit time spent outdoors.
 While outdoors, cover your mouth and nose with a damp cloth or towel. When returning indoors, leave outer clothing outside. Wash your face and hands with mild soap and lukewarm water.
- If necessary, children in schools in the affected area will be sheltered there. Parents should not try to pick up school children unless advised to do so.
- Use the telephone only if necessary.
- Do not pick produce or fruit. Food, produce, and packaged food already in your home are safe to eat.

WHAT SHOULD I DO IF I'M TOLD TO EVACUATE THE AREA?

- Listen for instructions on a local Emergency Alert System station.
- Prepare your home for a three-day absence; turn off all small appliances, faucets and lights. Turn down the furnace, if it is on. Be sure all air conditioners and fans are off. Lock windows and doors.
- Gather people in your home. Do not try and pick up children or relatives in schools, hospitals or nursing homes. These facilities have their own emergency procedures.
- Pack necessities. (i.e., needed medications, baby food and formula, credit cards, checkbook, cash, important papers, two changes of clothes per person, an extra pair of shoes per person, two blankets or a sleeping bag per person, toiletries, eyeglasses or contacts, battery-powered radios, batteries, flashlight and first aid kit)
- If you have livestock. Leave your livestock on the farm. Put them in a barn or other shelter, and leave them with stored feed and protected water. Arrangements for access to feed and water for your livestock will be coordinated by your county emergency management agency or department of emergency services. Federal and state agencies will do follow-up surveys on farm products to check for contamination.
- Leave if evacuation is advised for your area. Use one car per family. Close all car windows and vents. Listen to Emergency Alert System stations and proceed to a place more than 10 miles away from BVPS. You may want to stay at a reception center listed in this brochure.
- Law enforcement officials will control traffic and maintain security in evacuated areas.
- If you do not drive, get a ride from a friend or neighbor. Or go to a pick-up point listed in this brochure and a ride will be provided for you.

PUBLIC HOTLINE NUMBERS

A public information hotline will be open during an emergency. These lines are only active when the agency Emergency Operations Center (EOC) is activated. It will have current information. To use it, call one of these numbers:

BEAVER COUNTY	(724) 773-6767
STATE OF PENNSYLVANIA	(855) 542-6446

When Sirens Sound

If there is significant information that could affect your safety, or if protective actions are required to protect your health and safety, the standard "Alert Signal" will be sounded over the siren system that has been installed within an approximate 10-mile radius of Beaver Valley Power Station. This signal is a steady three-minute signal. If the Alert Signal is sounded in your community, tune your radio or TV to one of the County Emergency Alert Stations. A message will be broadcast advising you what action should be taken. Municipal police and firefighters may conduct neighborhood notification using mobile public address systems or door-to-door notification as a supplement to the siren system.

BEAVER COUNTY EMERGENCY ALERT SYSTEMS (EAS)

If you hear a siren, turn on a local radio or TV Emergency Alert System (EAS) station:

- AM 1230 WBVP
- AM 1020 KDKA
- AM 1460 WMBA

- Channel 11 WPXI
- Channel 4 WTAE
- Channel 2 KDKA

WHAT TO DO IF YOU ARE NOTIFIED OF AN EMERGENCY

- **Stay calm**. Turn on your radio or television to an Emergency Alert System station for information and directions.
- **Stay off the telephone**. The lines may be needed for official business. Your call could keep other people from getting emergency help.
- You may not be asked to do anything.
- EAS instructions will tell you the protective actions to be taken. The protective action could be Shelter-In-Place or Evacuate. Depending on the particular circumstances of the emergency, either protective action, or a combination, may be appropriate.

Relocation of School Children 2015/2016 School Year

In some emergencies it may be necessary to relocate school children. Children will be cared for at host schools until parents come for them. Do not pick-up your child from the school they attend. Complete information is available from your school district.

SCHOOL DISTRICT	HOST SCHOOL
ALIQUIPPA SCHOOL DISTRICT	Independence Middle School 2807 Bethel Church Road Bethel Park, PA 15102
AMBRIDGE AREA SCHOOL DISTRICT*	South Heights students will remain in designated school area until picked up by parent/guardian.
BEAVER AREA SCHOOL DISTRICT	Slippery Rock High School 201 Kiester Road Slippery Rock, PA 16057
BLACKHAWK SCHOOL DISTRICT	Northwestern Primary School 256 Elmwood Blvd. Darlington, PA 16115
CENTRAL VALLEY SCHOOL DISTRICT - Includes Beaver County Career and Technology Center	Canon-McMillan High School 314 Elm Street Canonsburg, PA 15317
HOPEWELL AREA SCHOOL DISTRICT	South Park High School 2005 Eagle Ridge Road South Park, PA 15129
MIDLAND BOROUGH SCHOOL DISTRICT - Includes Lincoln Park Performing Arts Charter School	Union Area High School 2106 Camden Avenue New Castle, PA 16101
NEW BRIGHTON AREA SCHOOL DISTRICT*	Fallston students will remain in designated school area until picked up by parent/guardian.
SOUTHSIDE AREA SCHOOL DISTRICT	Canon-McMillan high School 314 Elm Street Canonsburg, PA 15317
WESTERN BEAVER SCHOOL DISTRICT	Union Area High School 2106 Camden Avenue New Castle, PA 16101

 $^{{}^{\}star}\text{Schools}$ located outside of the Plume Exposure Pathway EPZ, however some students reside in the EPZ.

Recommended RoutesDuring an Evacuation

Evacuation routes are controlled by police for efficient movement out of your area. Once outside the 10-mile Emergency Planning Zone, use appropriate routes to your destination. If you need a temporary place to stay, continue on the designated route to your identified Reception Center. At the Reception Center you will be given directions to a Red Cross Mass Care Center nearby.

This list only includes the Municipalities that are within the Beaver Valley Power Station 10-Mile Emergency Planning Zone.

MUNICIPALITY	RECOMMENDED ROUTES	RECEPTION CENTER
ALIQUIPPA CITY	 I-376 east to Rt. 51 south to Rt. 88 south to South Park. Rt. 51 (Constitution Blvd.) south to Rt. 88 south to South Park. 	South Park Fairgrounds
BEAVER BOROUGH	PA 51 north to I-376 west to I-76 (PA Turnpike East) to I-79 north to Slippery Rock.	Slippery Rock University
BRIDGEWATER BOROUGH	PA 51 north to I-376 west to I-76 (PA Turnpike East) to I-79 north to Slippery Rock.	Slippery Rock University
BRIGHTON TOWNSHIP	I-376 west to 1-76 (PA Turnpike East) to 1-79 north to Slippery Rock.	Slippery Rock University
CENTER TOWNSHIP	 I-376 to Parkway West to I-79 south to Washington County Fairgrounds. Monaca-East Rochester Bridge to Rte. 65 south to I-79 south to Washington County Fairgrounds. 	Washington County Fairgrounds
CHIPPEWA TOWNSHIP	PA 51 to I-376 west to Rt. 108 Exit, west on Rt. 108 to Rts. 317 W/551 N, Rt. 317 west to Mohawk High School.	Mohawk High School
FALLSTON BOROUGH	I-376 west to I-76 (PA Turnpike East) to I-79 north to Slippery Rock.	Slippery Rock University
FRANKFORT SPRINGS BOROUGH	South on Rt. 18 to Washington County Fairgrounds.	Washington County Fairgrounds
GEORGETOWN BOROUGH	South on Rt. 168 to Rt. 18 to Washington County Fairgrounds.	Washington County Fairgrounds
GLASGOW BOROUGH	Rt. 168 north to I-376 west to Rt. 108 exit. Rt. 108 west to 317 W/551 N, Rt. 317 west to Mohawk High School.	Mohawk High School

Recommended Routes During an Evacuation continued on next page.

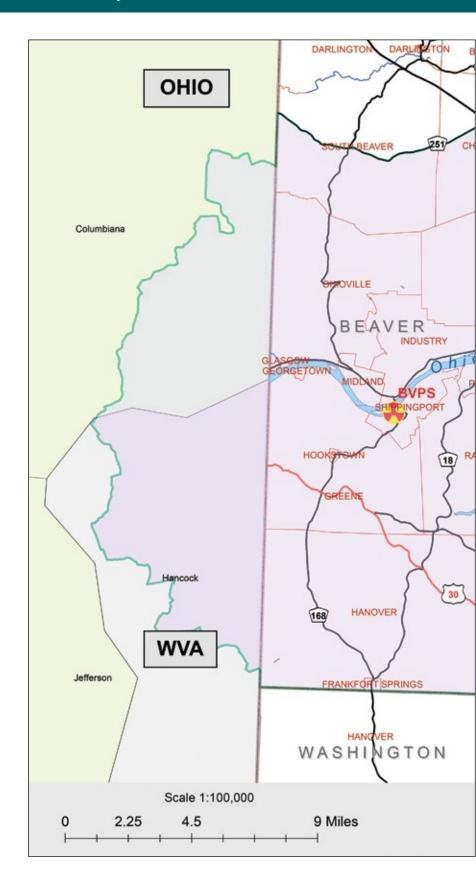
Recommended Routes During an Evacuation (continued)

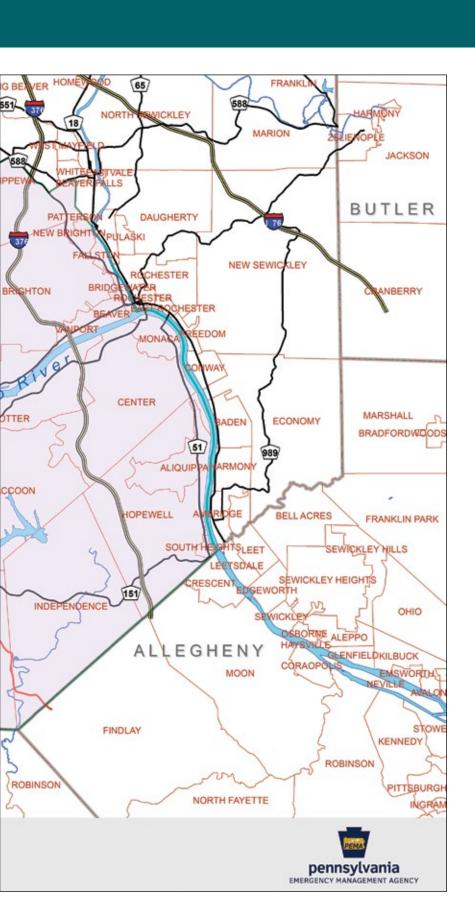
MUNICIPALITY	RECOMMENDED ROUTES	RECEPTION CENTER
GREENE TOWNSHIP	 East on Rt. 30 to I-79, south on I-79 to Washington County Fairgrounds. South on Rt. 168 to Rt. 18 south to Washington County Fairground. 	Washington County Fairgrounds
HANOVER TOWNSHIP	 East on Rt. 30 to I-79, south on I-79 to Washington County Fairgrounds. South on Rt. 18 to Washington County Fairgrounds. 	Washington County Fairgrounds
HOOKSTOWN BOROUGH	 East on Rt. 30 to 1-79, south on 1-79 to Washington County Fairgrounds. South on Rt. 168 to Rt. 18 south to Washington County Fairgrounds. 	Washington County Fairgrounds
HOPEWELL TOWNSHIP	 South on Brodhead Road to Flaugherty Run Road to I-376 east to Rt. 51 south to Rt. 88 south to South Park. East on I-376 to Rt. 51 south to Rt. 88 south to South Park. 	South Park Fairgrounds
INDEPENDENCE TOWNSHIP	 East on Rt. 151 to I-376 east to Rt. 51 south to Rt. 88 south to South Park. East on Rt. 30 to I-376 east to Rt. 51 south to Rt. 88 south to South Park. 	South Park Fairgrounds
INDUSTRY BOROUGH	Tusca Rd. west to Rt. 168, Rt. 168 north to I-376 west to Rt. 108 exit, west on 108 to 317 W/551 N to Mohawk High School.	Mohawk High School
MIDLAND BOROUGH	North on Rt. 168 to I-376 west to Exit Rt. 108, Rt. 108 west to Rts. 317 W/551 N, Rt. 317 west to Mohawk High School.	Mohawk High School
MONACA BOROUGH	Monaca-East Rochester Bridge to Rt. 65 south to I-79, I-79 to Washington County.	Washington County Fairgrounds
OHIOVILLE BOROUGH	North on Rt. 168 to I-376, west on I-376 to Rt. 108 exit, west on Rt. 108 to Rt. 317 W/551 N, Rt. 317 west to Mohawk High School.	Mohawk High School

Recommended Routes During an Evacuation (continued)

MUNICIPALITY	RECOMMENDED ROUTES	RECEPTION CENTER
PATTERSON HEIGHTS BOROUGH	Darlington Road to 8th St. Hill to Rt. 51, north on Rt. 51 to I-376, west on I-376 to Rt. 108 exit, west on Rt. 108 to Rts. 317 W/551 N, Rt. 317 west to Mohawk High School.	Mohawk High School
PATTERSON TOWNSHIP	Darlington Road to 8th St. Hill to Rt. 51, north on Rt. 51 to I-376, west on I-376 to Rt. 108 exit, west on Rt. 108 to Rts. 317 W/551 N, Rt. 317 west to Mohawk High School.	Mohawk High School
POTTER TOWNSHIP	I-376 to I-79 south to Washington County Fairgrounds.	Washington County Fairgrounds
RACCOON TOWNSHIP	 East on Green Garden Road, to I-376 east to Rt. 51 south to Rt. 88 south to South Park. North on Rt. 18 to I-376 east to Rt. 51 south to Rt. 88 south to South Park. 	South Park Fairgrounds
SHIPPINGPORT BOROUGH	South on Rt. 18 to Washington County Fairgrounds.	Washington County Fairgrounds
SOUTH BEAVER TOWNSHIP	Rt. 168 north to I-376 west to exit Rt. 108, Rt. 108 west to Rts. 317 W/551 N, Rt. 317 west to Mohawk High School.	Mohawk High School
SOUTH HEIGHTS BOROUGH	Rt. 51 south to Rt. 88 south to South Park Fairgrounds.	South Park Fairgrounds
VANPORT TOWNSHIP	I-376 west to I-76 (PA Turnpike East) to I-79 north to Slippery Rock.	Slippery Rock University

10-Mile **Emergency Planning Zone**





Reception Centers and **Pick-up Points** for Persons in Need of Transportation

RECEPTION CENTERS

A Reception Center is a location where you first go to register and receive general information including; assistance in contacting others and directions to a care center.

The following places become reception centers in the event of evacuation. Other centers will be opened if necessary. Their locations will be announced on local radio or television stations.

- South Park Fairgrounds, Buffalo Drive, South Park, Allegheny County, PA 15129
- Slippery Rock University, 107 Old Main, Slippery Rock, Butler County, PA 16057
- Washington County Fairgrounds, 2151 North Main Street, Washington, Washington County, PA 15301
- Mohawk High School, 385 Mohawk School Road, Bessemer, Lawrence County, PA, 16112

PICK-UP POINTS	
ALIQUIPPA CITY	 Parking lot beside Dunkin' Donuts, Brodhead Road Aliquippa Elementary School, 21st Street Aliquippa Shopping Center, Brodhead and Mill West Aliquippa, Main & 3rd
BEAVER BOROUGH	 Trinity Lutheran Church, 3rd Street SS Peter & Paul Church First Presbyterian Church College Square School King Beaver Apartments Beaver Fire Department – Market Street
BRIDGEWATER BOROUGH	 Bridge & Market Street Union Building and Loan, Leopard Lane Bruster's Ice Cream, Riverside Drive Bert's Wooden Indian, Leopard Lane
BRIGHTON TOWNSHIP	1. Fire Station #1, 1120 Dutch Ridge Road 2. Fire Station #2, 2295 Tuscarawas Road 3. Fire Station #3, Dutch Ridge Road at Grange
CENTER TOWNSHIP	1. #1 Fire Company, Brodhead Road and Main Street 2. Main Entrance, Beaver Valley Mall
CHIPPEWA TOWNSHIP	 Municipal Building, Darlington Road Methodist Church, Darlington Road Saint Monica Catholic Church, Darlington Road Camp Baker, (if in season), Anchortown Road
FALLSTON BOROUGH	1. Fallston Borough Building, 90 Beaver Street 2. Brady's Run Grill, Rt. 51
FRANKFORT SPRINGS BOROUGH	1. Frankfort Springs Borough Building, Rt. 18
GEORGETOWN BOROUGH	1. Hookstown Volunteer Fire Hall, Georgetown
GLASGOW BOROUGH	1. Smith's Ferry Methodist Church
GREENE TOWNSHIP	1. Hookstown Fire Hall, Greene Township 2. Hookstown Grange Hall, Greene Township
HANOVER TOWNSHIP	1. Hanover Township Building, Rt. 168 2. Hanover Fire Department, Rt. 18

Pick-up Points for Persons in Need of Transportation

HOOKSTOWN BOROUGH	1. Hookstown Fire Hall
HOPEWELL TOWNSHIP	 Green Garden Shopping Center, Green Garden Road Crestmont Shopping Center, Brodhead Road Hopewell Shopping Center, Brodhead Road Fire Department #1 on McKinley Road Fire Department #2 on Gringo Road Sonoco A-Plus at 5 Points, Broadhead Road
INDEPENDENCE TOWNSHIP	1. Municipal Building, Rt. 151
INDUSTRY BOROUGH	 The Willows on Rt. 68 #2 Fire Station, Engle Road at Willowbrook
MIDLAND BOROUGH	 Lincoln Park School Presentation Church, Regan Hall Senior Citizen Building Midland Heights Community Building
MONACA BOROUGH	 Monacatootha Apartments St. John's Church Former 4th Ward School Central Valley Middle School AC Edgecombe Apartments
OHIOVILLE BOROUGH	 Four-Mile U.P. Church, 6440 Tuscarawas Road Borough Building, R.D. 1, Industry New Salem Presbyterian Church, Salem Church Road Ohioville Fire Department, Salem Church Road
PATTERSON HEIGHTS BOROUGH	1. Patterson Heights Fire Department, 600 7th Avenue
PATTERSON TOWNSHIP	1. Franciscan Manor, Darlington Road 2. Riverview United Methodist Church, Darlington Road
POTTER TOWNSHIP	1. Potter Twp., Municipal Building, 206 Mowry Road
RACCOON TOWNSHIP	1. Raccoon Township Municipal Building, Rt. 18 2. Raccoon Township Firehall, Patterson Road
SHIPPINGPORT BOROUGH	1. Shippingport Community Building, Rt. 3016
SOUTH BEAVER TOWNSHIP	1. South Beaver Fire Department, Rt. 168
SOUTH HEIGHTS BOROUGH	 South Heights Fire Hall, Jordan Street Intersection of Crawford and Highland Avenues Intersection of Hill Road and Gibson Avenue
VANPORT TOWNSHIP	 Tamaqui Village Social Hall Van Buren Social Hall Vanport Presbyterian Church I.B.E.W. Building, Sassafras Lane

Nuclear **Energy FAQs**

HOW IS NUCLEAR ENERGY MADE?

A nuclear energy plant is much like a power plant that burns coal or oil. The difference is the source of heat. At the Beaver Valley Power Station, heat comes from uranium instead of coal or oil. Uranium atoms are split to produce heat. The heat is used to boil large amounts of water. The water is turned into steam. The steam runs a turbine generator to make electricity. When uranium atoms are split, radiation is produced. Normally, a nuclear power plant releases very small amounts of radiation as a gas. At most, this will add only one or two millirem to the normal dose received by people who live near the plant. This radiation is less than the limit set by the law. No radiation is released from cooling towers.

WHAT IS RADIATION?

Radiation has been part of our natural environment since the Earth was formed. The planet is bathed in cosmic radiation from outer space, and radioactive materials naturally present in the soil, rocks, air and seawater also emit this type of energy. From the very beginnings of human civilization, radiation has been part of everyday life.

SOURCES OF RADIATION

We are exposed to small amounts of radiation every day. It is in the air we breathe, the food we eat, even inside our own bodies. It is normal to be exposed to small amounts of radiation, but to be safe you should limit the amount. Radiation doses to people are measured in millirem. The average American receives over 300 millirem of radiation per year from nature – medical procedures, such as CT scans, add about the same amount of radiation dose.

HOW IS RADIATION CONTROLLED?

The U.S. Environmental Protection Agency and the U.S. Nuclear Regulatory Commission are the principal federal agencies responsible for establishing radiation protection regulations. EPA establishes standards to protect the general environment. The NRC prescribes and enforces limits on the amount of radiation that workers and members of the public can receive from commercial use of radioactive materials.

Radiation safety is based on time, distance and shielding. The less time spent near a source, the less radiation received. The greater the distance from a source, the less radiation received. Shielding also plays a vital role. For example, dentists place a lead blanket on patients receiving X-rays. Used nuclear power plant fuel is stored underwater or in steel-lined concrete containers to protect people from penetrating radiation such as gamma rays.

Although scientists have found no adverse health effects from doses lower than 10,000 millirem, radiation experts recommend keeping doses from man-made sources as low as reasonably achievable.

If you would like more information on radiation, please visit the FirstEnergy Nuclear Operating Company website at www.fenoc.com.